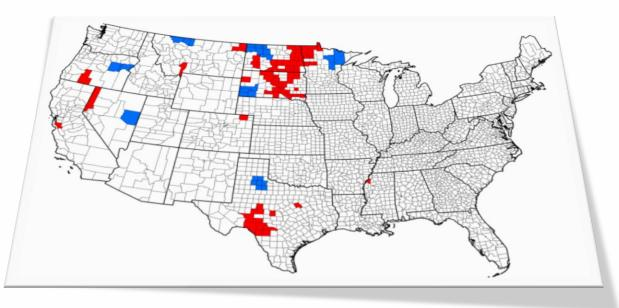


## USGS/EPA Collaboration: Bacillus anthracis in American Soils: From Sample Collection to Data Application

#### Erin Silvestri (EPA) and Dale Griffin (USGS)









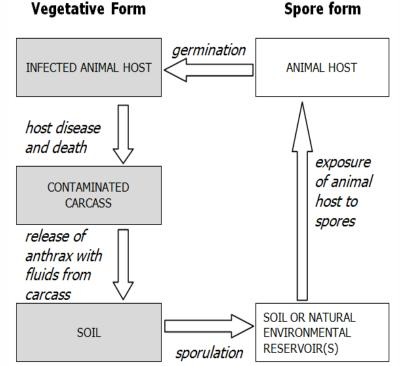
- Background
- Sample collection protocols
- Naturally occurring Bacillus anthracis
- Methods to recover and analyze *B. anthracis* from soils
- Spore germination
- Lessons learned and gaps



## **B. anthracis in Soil**



- *B. anthracis* is the causative agent for anthrax.
- *B. anthracis* is naturally occurring in many soil environments and can persist in soil for many years.
- Outbreaks of anthrax in wildlife and livestock are often associated with old graves of anthrax stricken animals and suitable soil conditions.
- The presence of *B. anthracis* in the environment depends on many factors.



*B. anthracis* natural lifecycle; modified from Schuch and Fischetti (2009).



# **B.** anthracis and Incident Preparedness



- *B. anthracis* sent in the mail to intentionally inflict disease in 2001

   Raised questions about persistence, recovery, and clean-up of *B. anthracis.*
- Knowledge of environmental background data for *B. anthracis* could help decision makers better prepare for an incident.
- Soils remains one of the most difficult materials to analyze for *B. anthracis.*







- USGS and EPA collaboration initiated in 2010.
  - Both agencies were interested in:
    - The natural background distribution of microbial pathogens.
    - Factors that influence disease prevalence.
    - Distinguishing natural outbreaks from those due to terrorism.
  - EPA also had interest in:
    - Improving sample collection and analysis of pathogens in soil.
  - USGS also had interest in:
    - Support for long term USGS personnel involvement.



### **Capabilities and Assets**



-USGS:

- Availability of USGS mineralogy and geochemistry data and soils samples.
- Technician support for mapping various pathogen distributions and outbreaks.
- Availability of a microbiology laboratory support facilities.

- EPA:

- Available funding to support the research.
- Availability of contract to support laboratory work at EPA facility.



## Sample Collection Protocol for Bacterial Pathogens in Surface Soil



- USGS and EPA effort
- Protocol for collecting, handling, shipping of soil samples taken from the top 0-5 cm of soil (surface soil)
- Based on the procedures used by U.S. Geological Survey (USGS) during its North American Geochemical Landscapes Pilot Studies
- Guide for developing sampling plans and other site-specific documentation





**Use and Purpose** 




|               | Level 1<br>Protocol                                   | Level 2<br>Protocol   |  |  |
|---------------|---|---|--|--|
| Purpose       | Background study or surveillance of surface soil      | Suspected or known<br>accidental contamination<br>in surface soil |  |  |
| Sampling Team | 1 person  | 2 people  |  |  |
| Doloo         | All duties  | Collector – collects samples                                      |  |  |
| Roles         | All duties  | Assistant – supplies and documentation                            |  |  |
| PPE           | Gloves, dust mask, booties, safety glasses or goggles | Gloves, booties, full face respirator, and Tyvek suit             |  |  |

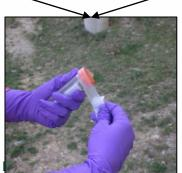


### **Protocol Summary**



- 50 mL sterilized tubes
- Applicable for most types of soil
- Top 0-5 cm of soil
- Step-by-step instructions for Level 1 and Level 2 collection
- Field log and chain of custody forms provided
- Soil moisture, temperature, pH, and other landscape characteristics recorded
  - Office of Research and Development National Homeland Security Research Center, Decontamination and Consequence Management










#### USGS North American Soil Geochemical Landscapes Project (NASGLP)

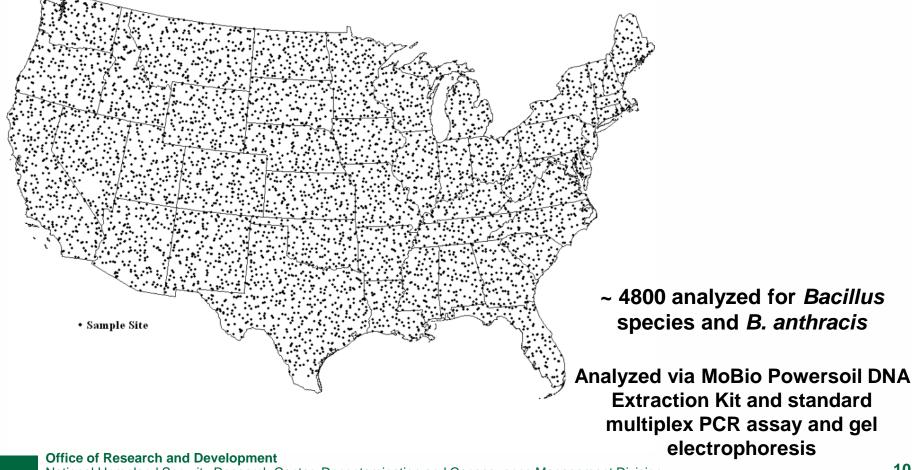
- Soil collected at a density of 1 site per 1600 km<sup>2</sup> to expand baseline geochemical and microbiology data for the U.S., Canada, and Mexico.
- Generalized random tessellation stratified design for sample site selection
- Pilot studies began in 2004 and sample collection ran from 2007-2010



http://pubs.usgs.gov/of/2014/1082/



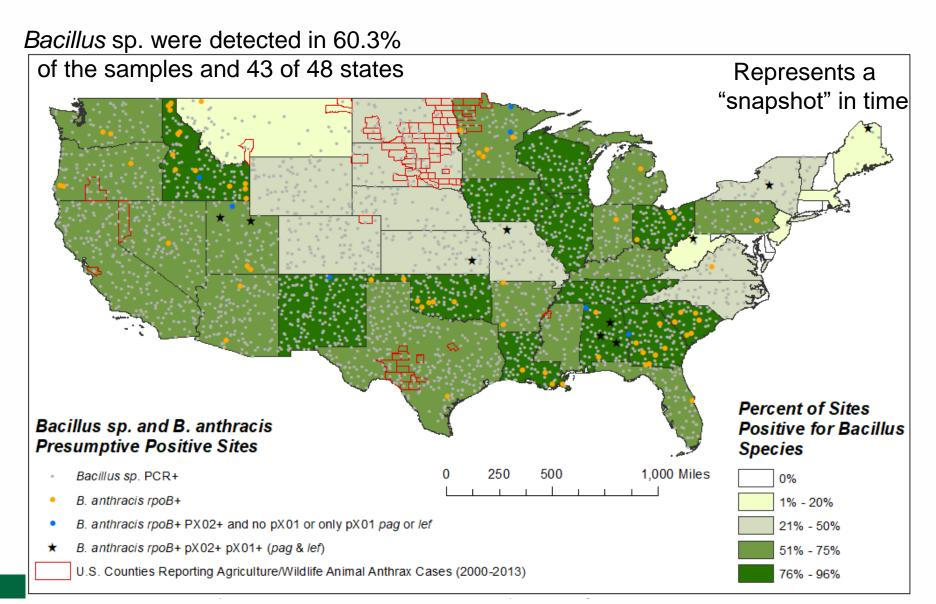
USGS and EPA collaborated on analysis of the NASGLP samples for presence of biological agents of interest in the 48 conterminous states





#### Detected Samples versus Outbreak Locations

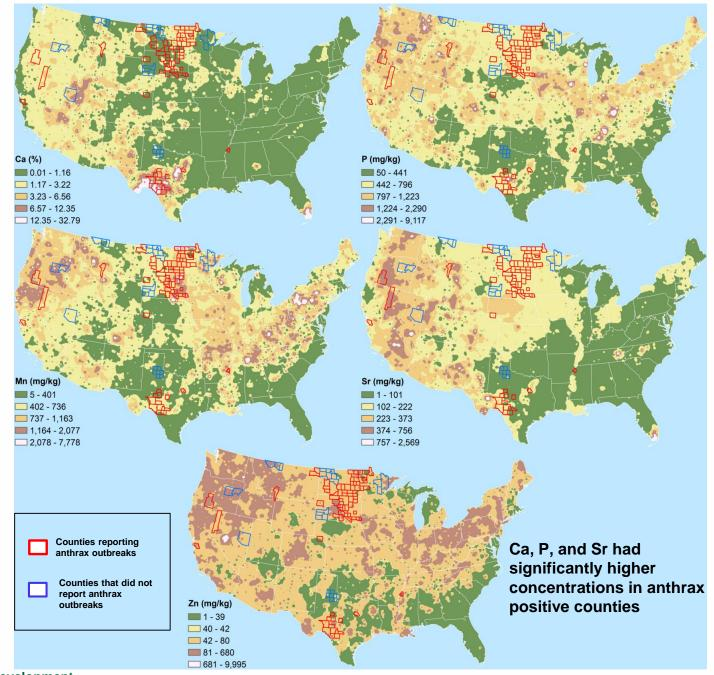




United States Environmental Protection Agency



Elemental Data Compared to Counties Reporting/ Not Reporting Animal Anthrax Cases



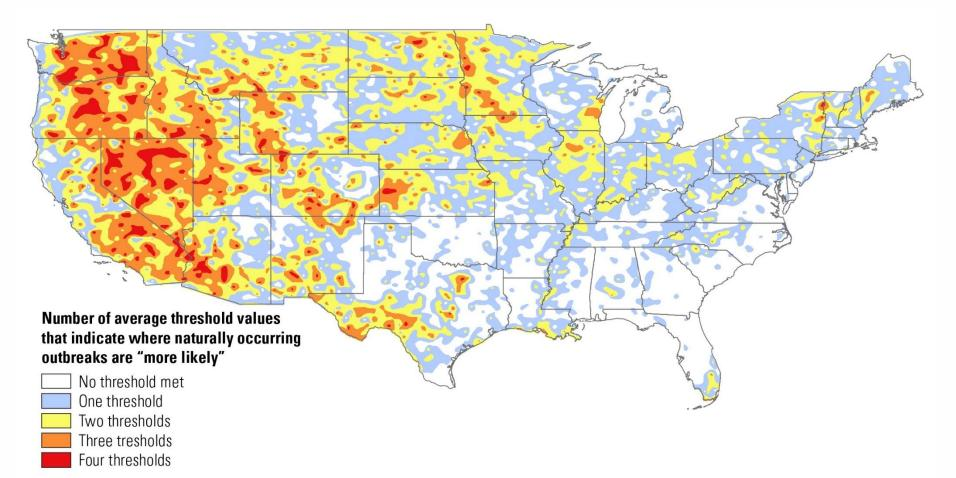
Office of Research and Development

National Homeland Security Research Center, Decontamination and Consequence Management Division



#### Mapping Areas where Outbreaks **Set USGS** are "More Likely" Based on **Geochemical Thresholds**





National Homeland Security Research Center, Decontamination and Consequence Management Division

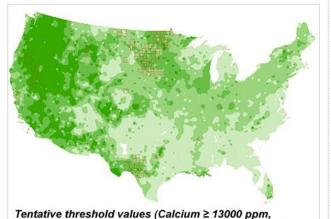




### Joint EPA/USGS webpage to highlight collaborative projects

https://coastal.er. usgs.gov/develop ment/gittens/soilpathogens/

| < 2 C  | 1 (i) https:/  | //coastal.er.usgs | .gov/develor  | pment/gittens/soil-p | athogens/                  |                           |                         |                     |
|--|----------------|-------------------|---------------|----------------------|----------------------------|---------------------------|-------------------------|---------------------|
| 👖 Apps 🔺   | r Bookmarks    | Esri course (     | 🐧 MDU FTP     | 🕒 A Spoon Fulla Suga | ar, 🔰 🖼 CSID - Dashboard   | d 🗋 Here are your weekly  | 🛛 🔯 Home Depot Credit C | 🕒 Home   HIFLD Open |
|  |                | UNITED STAF       | 15.           |                      |                            |                           |                         |                     |
| <b>M</b>   | NG             |                   | T SOME        |                      |                            |                           |                         |                     |
| science for  | a changing wo  | orid              | TREAM         |                      |                            |                           |                         |                     |
| St. Pete   | ersburg (      | Coastal and       | d Marine      | e Science Cent       | ter                        |                           |                         |                     |
| St. Petersbur  | rg Coastal and | Marine Science    | Center > Join | it USGS/USEPA Pathor | gens in Soils Geographic ' | Information Systems Proje | ect                     |                     |
| Joint U  | SGS/USE        | FPA Patho         | dens in       | Soils Geogra         | phic Informati             | ion Systems Pro           | piect                   |                     |
|  |                |                   | gene          | cono congra          | P1110 1111-111             |                           | ,                       |                     |
| 1000 (1000) (100 |                |                   | rch 👻         | Publications         | Collaborators Co           | ontact                    |                         |                     |



Manganese ≥ 463 ppm, Phosphorus ≥ 580 ppm, and Strontium ≥ 170 ppm) used to identify where a naturally occurring outbreak is "more likely" to occur than in other locations, with all other variables held constant.

#### Counties

Counties with Confirmed Agricultural/Wildlife Anthrax Cases since 2000 (78)

No Thresholds Met One Threshold Met Two Thresholds Met

Three Thresholds Met

All Thresholds Met

For the Joint USGS/USEPA Pathogens in Soils Geographic Information Systems Project, the USGS and USEPA collaborated on studies to determine

#### RESEARCH



#### Development of a sampling protocol for bacterial pathogens in surface soil

USGS and USEPA collaborated on a protocol to describes the activities and considerations for the collection of bacterial pathogens from representative surface soil samples for (1) assessing background levels or other typical analytical activities and (2) in response to known or suspected contamination events.



#### Method Development for Bacillus anthracis analyses

The USGS and USEPA collaborated to make improvements in processing and analytical methods for detection of B. anthracis spores in soil.



#### Geographic Information Systems (GIS) model development

Development of a GIS web based model for the use in determining environments that support the survival of select pathogens and areas that may be more prone to naturally occurring outbreaks. Click to view interactive model.

#### **RELATED LINKS**

USGS North American Soil Geochemical Landscapes Project website and interactive map

EPA Homeland Security Research

#### PUBLICATIONS

Anthrax and the geochemistry of soils in the contiguous United States -Geosciences

Assessing the potential for Bacillus spore transport from an indoor release to external environments - Biosecurity and Bioterrorism

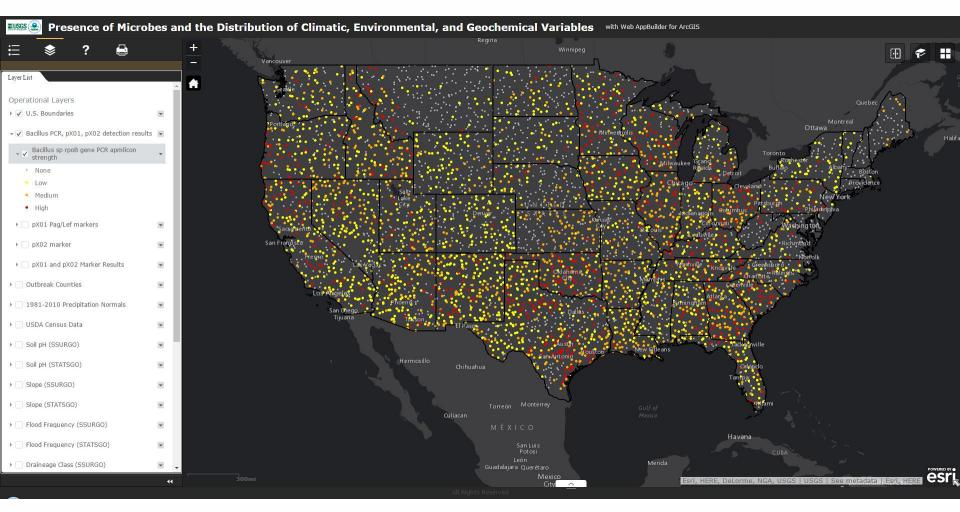
USEPA/USGS collection protocol for bacterial pathogens in surface soil - EPA (1.7 MB PDF)

all publications



#### Online Interactive Maps Developed Protection to Display Background Pathogen Data, Geochemical Data, and Climatic Data





#### Bacillus species - rpoB gene – PCR amplicon

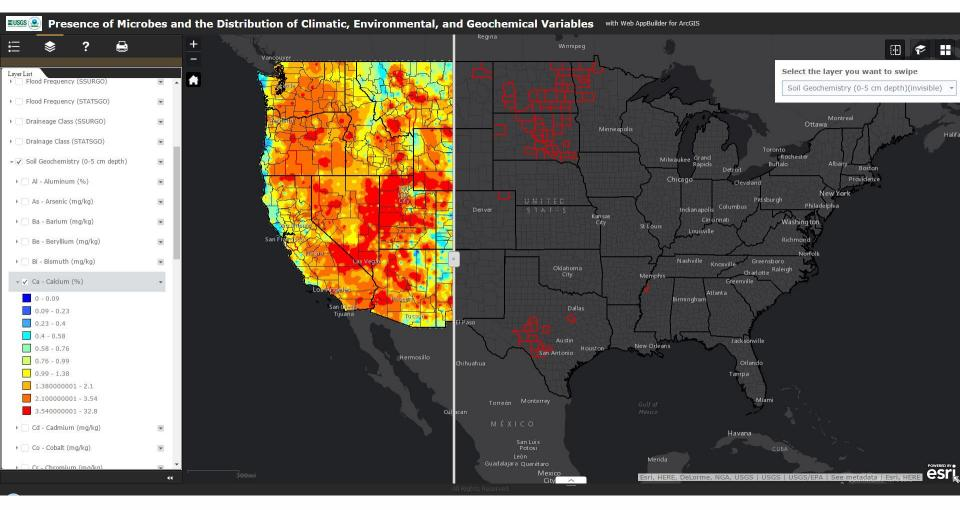
Office of Research and Development

National Homeland Security Research Center, Decontamination and Consequence Management Division



#### Web Maps Example Showing Slider Tool

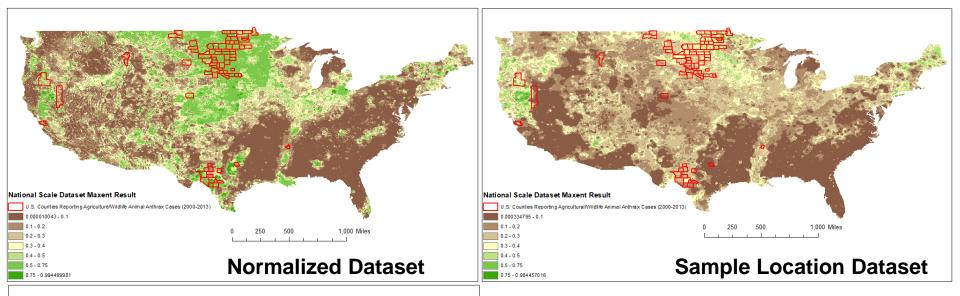


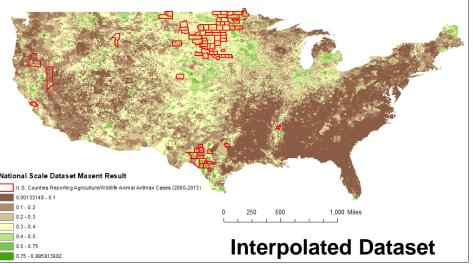




### Maxent Modeling Using Anthrax Outbreaks as the Presence Variable







#### Take Away Messages:

- Map results will differ depending on how data is treated, type of modeling used, and the scale used
- Choosing the right metric for measuring model performance is important



## Efforts to Develop Soil Processing and Analysis Methods for *B. anthracis* in Soil Samples



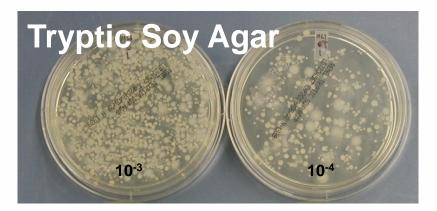


# Issues Detecting Spores with Culture



- Culture is typically considered the "gold standard."
  - However, use of culture with nonsterile soil is difficult due to presence of background microorganisms in the soil.

Nonsterile loam soil with no *B. anthracis* spores added shows growth in selective media of background organisms





\* polymyxin-lysozyme-EDTA-thallous acetate



## **Processing Soil Samples**



- PCR can be used to detect low numbers of spore DNA.
  - Sample processing is needed to remove debris, chemical components, and biological impurities that can interfere with detection.



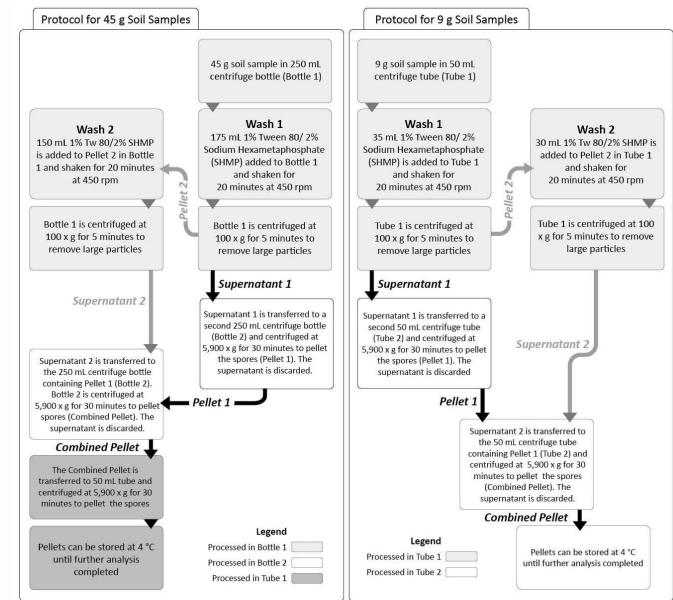
- Bacillus colony forming units (CFU) recovered from soil spike on TSA spread-plate
  - Note the carryover of soil particulate matter that could inhibit PCR

### **Development of an Optimized Processing Protocol**

United States Environmental Protection Agency

# Science for a changing world

Efforts began in May 2012 to optimize extraction of *B. anthracis* spores from soil



#### Office of Research and Development

National Homeland Security Research Center, Decontamination and Consequence Management Division



#### Loam, Sand, and Clay Soils







### **Enrichment of Soil Samples**



- Enrichment of samples might help improve detection of low number of viable spores in the presence of non-target organisms
- Enrichment PCR brings advantages from both culture and PCR techniques to bear on analytical challenge
- Samples processed at Time= 0 and Time = 24 hours to assess viability





### Preliminary Study with Enrichment



- We compared the optimized processing protocol (followed by use of culture) to an enrichment-PCR protocol
- Wanted to determine if lower number of spores can be detected with enrichment-PCR
- The experiments utilized:
  - 9g of sterile soil
  - Spikes of 1350, 675, 225, 45 and 4.5 per 9g of soil





### Optimized Process/Culture Compared to Enrichment-PCR Study Results



- The optimized protocol/culture could only detect spores in samples spiked with at least 225 spores/9g soil for loam and sand and 45 spores/9g soil in clay soils or higher.
- The enrichment-PCR assay was able to detect spores at all spike concentrations including the lower level spikes (4.5 spores/9 g soil).
- The enrichment-PCR assay has the potential to be more sensitive method for detecting spores in soil samples than the optimized processing protocol



Influence of Clays on Spore Germination

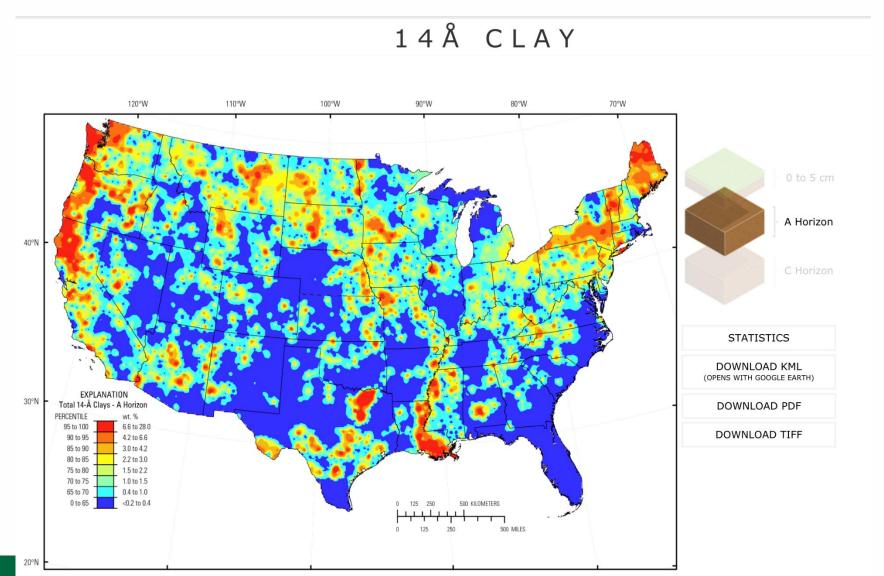


- Clay soil CFU percent recoveries were greater than 100% of the spike, indicating a potential influence of clay in spore germination.
- To assess the influence of clays on spore germination:
  - Sterile pure sand and clay and sand:clay soil mixtures were spiked with concentrations of spores as previously described.
- The CFU assay detected an average of 11 CFU/9 grams of soil for pure sand through a stepped increase of 14 CFU/9 grams of soil for pure clay.



**Geochemistry of Soils** 

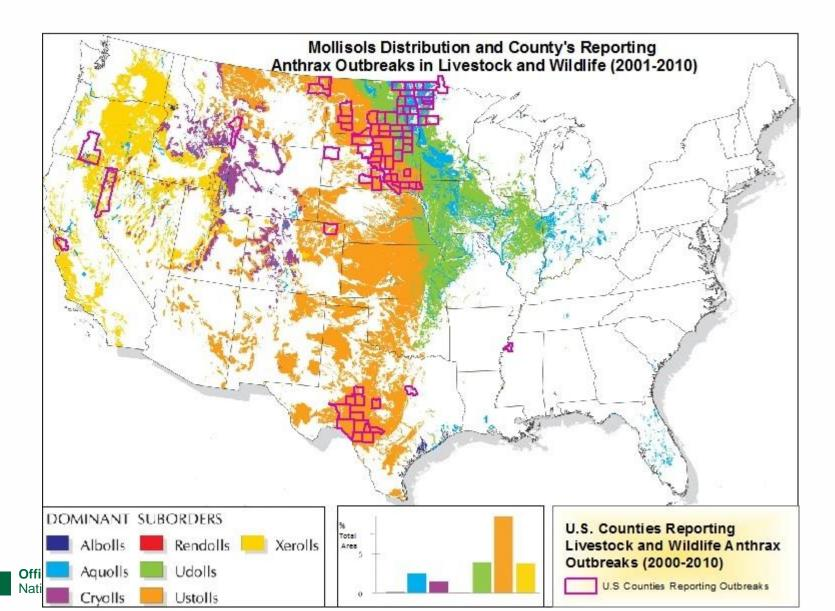






#### **Soil Distribution and Outbreaks**







## **Spore Germination Project**

- Evaluate conditions that cause spores to become dormant or remain viable in the soil using soil microcosms.
- Study the migration of spores in the subsurface using soil columns and chambers.
- Will be useful for:
  - Predicting conditions where exposure to natural or intentionally released
     *B. anthracis* might occur for long periods of time.
  - Aiding responders in decontamination decisions regarding contaminated soil.
- · Currently in the initial stages of research.



#### **Lessons Learned and Gaps**

- Currently no collection procedure for sub-surface soil or soil containing vegetation
- Analysis of soil for presence of *B. anthracis* is extremely difficult:
  - Culture can't be used with native soils and current processing protocols are showing interference with PCR
- Re-analysis of USGS soil samples using improved processing and analysis methods may help identify additional locations where *B. anthracis* could be located
- When mapping *B. anthracis* presence data, the scale, treatment of the data, and appropriate model metrics are important for accurate map interpretation
- Determination of factors that affect spore germination will help inform decontamination decisions



Office of Research and Development National Homeland Security Research Center, Decontamination and Consequence Management Division



#### **Disclaimer**

- USGS collaborated with the EPA, through its Office of Research and Development under EPA IA# DW14-95774801, DW14-92404401, and DW 14-92486401 on the analysis of samples for the presence of *Bacillus* and *B. anthracis*, GIS mapping efforts, sample collection procedure, and spore germination project.
- This content has been peer and administratively reviewed and has been approved for publication as a joint USGS and USEPA publication. Note that approval does not signify that the contents necessarily reflect the views of the USEPA or the USGS. Reference herein to any specific commercial product, process, or service by trade name, trademark, manufacturer, or otherwise does not necessarily constitute or imply its endorsement, recommendation, or favoring by the United States government. The views and opinions expressed herein do not necessarily state or reflect those of the United States government and shall not be used for advertising or product endorsement purposes.