# Navajo Abandoned Uranium Mine

# **Site Screen Report**

This form is for use at the site of abandoned uranium mines (AUM) located on Navajo Nation lands. Applicable sites include all mine and mine features that have or have not undergone reclamation by the Navajo Abandoned Mine Lands Reclamation Program, including features, adits, pits and waste piles. Applicable sites also include all AUM sites listed in the USEPA CERCLIS database, all sites listed in the 2008 AUM GIS Report issued by USACOE and USEPA, all AUM sites on allotment lands associated with the Navajo Nation, and any and all AUM sites not listed in any database located on Navajo lands. Reconnaissance of any sites located on lands adjacent to Navajo lands that may be impacting Navajo lands will need to be coordinated with the authorities appropriate to those lands.

The purpose of the form is to ascertain the status and location of the identified AUM site, and record all immediate site information associated with the mine site. Decisions and recommendations on what additional steps are needed will be provided on a separate document.

### NA-0505B AUM Site

Navajo AUM Northern Region

Prepared by:

Weston Solutions, Inc.

Contract: W91238-06-F-0083

12767.063.496.1111

August 2010

## Part I Site Identification, Location and Status Site Names and ID numbers as applicable Mine ID: 621 Map ID: N90 **CERCLIS:** NNN000909026 Navajo Abandoned Mine Land Reclamation Program: NA-0505 Local name / Aliases: None **Chapter and local area:** Sweetwater Chapter County: Apache State: Arizona **Lat/Long:** 36.794957551 N / -109.281172878 W Nearby road and highway: Highway 160 Local Post Office: Teec Nos Pos Surface Land Status: check one or more and provide ownership and contact information below **Tribal Trust Land Public lands Private Tribal Fee Land Bureau of Land Mgmt Allotment** State Fee land **Subsurface Mineral Rights:** No information on subsurface mineral rights ownership was found in the EPA/AUM Database. **Claim and operator information:** The mine site surface land status is classified as Tribal Trust Land. No other historical ownership / lease information was identified in the EPA/AUM database. Number of residential structures within 200 feet of mine: None

**Estimated volume of mine waste onsite:** 40 yd<sup>3</sup>

#### Part II Summary of radiological readings

#### **Highest gamma radiation measurement:**

179,614 counts per minute (cpm)

#### Describe any other radiological measurements:

A total of 1,368 gamma radiation measurements were collected from the mine site, ranging from 7,702 cpm to 179,614 cpm. The measurements are represented in Figures 1 and 2.

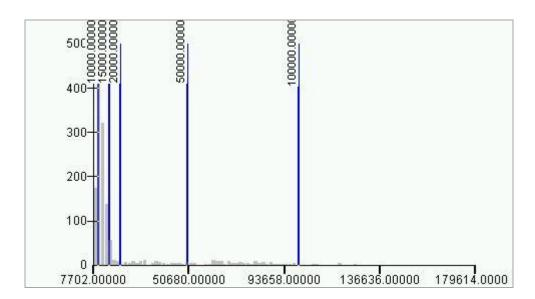
### **Background Locations**

**Average background** = 9,121 cpm

#1 9,121cpm

#### **Distribution Chart and Statistics:**

The following chart and statistics were generated by ESRI ArcGIS 9.3.1, and show the general distribution of the site gamma radiation measurements. The horizontal X axis represents the gamma radiation reading levels in cpm (lowest levels to the left). The vertical Y axis represents the frequency of each gamma radiation level.



 Count:
 1368

 Minimum:
 7702,00000

 Maximum:
 179614,00000

 Sum:
 28301466,00000

 Mean:
 20688,20614

 Median:
 11451,00000

 Standard Deviation:
 23923,98217

#### Part III Status of Reclamation and Mine Waste

The following information was obtained from the Navajo Abandoned Mine Land Reclamation Program (NAMLRP) Point Features Database:

NAMLRP Status of the mine site: Reclaimed: Yes Waste Pile onsite: No

**NAMLRP Project Number:** NA-0505

**NAMLRP Mine features:** 1 Rim Strip / Pit, 1 Portal

The following information was obtained from field observations collected during the 2010 site screening:

Provide description and status of all mine sites and features at site. Include all waste piles, adits, pits and other features, and indicate whether they are open, closed, covered, capped, buried or unreclaimed. Indicate approximate size, shape and extent, including description of any reclamation caps. Note condition of all caps.

#### **Observed reclamation work and status:**

#### **Adits**

None

#### **Waste Piles**

Waste pile associated with excavation pit, approximately 40 yd<sup>3</sup>

#### **Pits**

Small excavation pit

#### **Shafts**

None

#### **Other Debris and Mine Features**

None

#### **Part IV**

#### **Site observations and Environs**

Observed Structures: list number of and describe human habitation status of structures at the following distances from mine:

0 to 200 feet: None

200 feet to 0.25 mile: None

Observed Public or commercial structure: list and describe all schools, clinics, Chapter Houses, places of business and any other structure used by members of the community at the following distances:

0 to 200 feet: None

200 feet to 0.25 mile: None

Levels measured around the perimeter(s) of the identified structure(s):

None

Observed water sources: list the number and type of wells and surface water sources that are potentially used for human consumption at the following distances from the mine:

**0 to 0.25 miles:** Streambed heading SW onsite

**0.25 miles to 4 miles:** None

Sensitive environments: note and describe all sensitive environments located within visible range of the mine site, including: wetlands, endangered species, habitats and approximate locations of sites that may be under protection of the government of the Navajo Nation.

None

Known Site History: include information from interviews with Chapter officials and residents. Note information on mine ownership, type of mining operation, period of operation, known amount of production, and any other information as provided.

NA-0505B mine consists of an area of 2,481.4 m<sup>2</sup>. The mine was not identified as ever being operational. No other historical information or any additional ownership / lease information was identified in the EPA/AUM database.

Part V Response Action Summary

**Site Name(s):** NA-0505B **Chapter:** Sweetwater

**Decision Criteria** 

Is there an unreclaimed waste pile at the site? Yes

At what distance from the waste pile is the nearest residential structure located? None

At what distances from the waste pile are there potential drinking water sources? None

Is there a reclamation cap or sealed adit in place at the site? No

Is the cap/seal functionally intact? None

Is the cap/seal sufficiently degraded to create a concern about releases? None

At what distance from the cap/seal is the nearest domestic structure located? None

At what distance from the cap/seal is the nearest domestic drinking water source? None

**Summary of emergency response factors** 

None

**Summary hazard ranking system factors** 

None

**Summary of reclamation factors** 

Small excavation pit; unreclaimed waste rock

### Part VI Photos



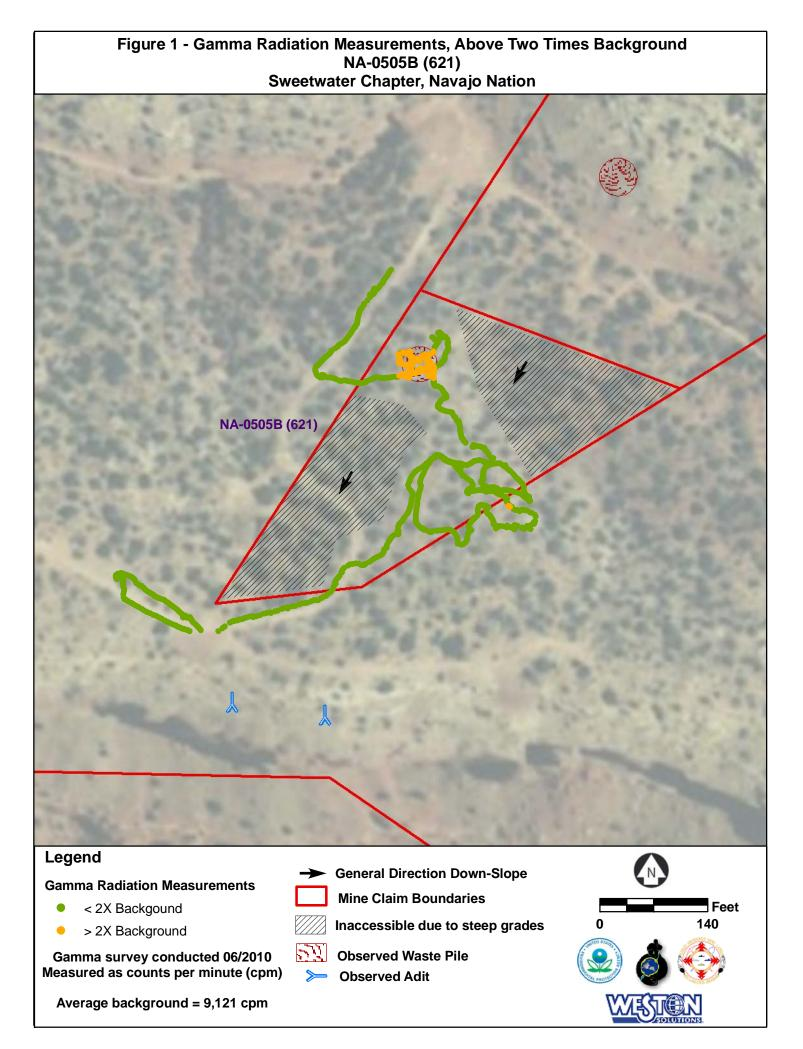
Photo 1. NA-0505B site

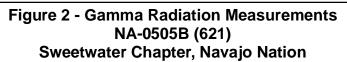


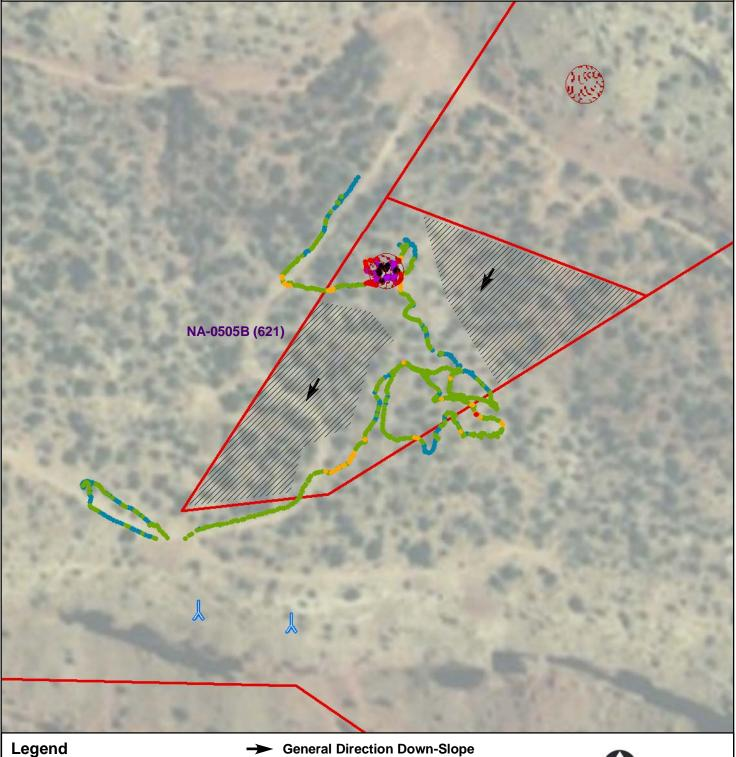
Photo 2. NA-0505B site, waste rock

### Part VII Contacts Reports and Information

Name:	<u>Stanley Edison (928) 871-6861</u>	
	Eugene Esplain (928) 871-7331	
Title or official role (if any) Navajo EPA Superfund Program		
AddressPO Box 2946, Window Rock, AZ 86515		
Information provided <u>Lead Regulatory Agency</u>		
Name		
Title or official role (if any)		
Telephone number		
Information provided		
Name		
Title or official role (if any)		
Telephone number		
Information provided		
Information	on provided	
Information	on provided	
	on provided	
Name		
Name		







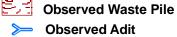
#### **Gamma Radiation Measurements**

- 0 10,000
- 10,000 15,000
- 15,000 20,000
- 20,000 50,000
- 50,000 100,000
- > 100,000

**General Direction Down-Slope** 



Inaccessible due to steep grades



Gamma survey conducted 06/2010 Measured as counts per minute (cpm)

Average background 9,121 cpm

